#### 2016 Infrastructure Tracker Annual Update April 14, 2016



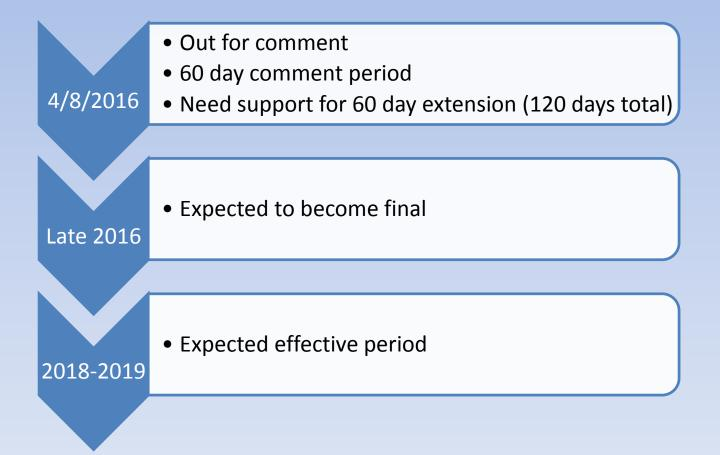
# Agenda

- PHMSA Mega Rule
- Belt Line Replacement
  - Current Projects
  - Public Relations Efforts
  - Scheduling
  - Cost Variance
- High Pressure Replacement
  - Scheduling
  - Prioritization
  - Current Projects
  - Cost Variance

## Pipeline Safety "Mega Rule" (not final)

- New requirements include
  - Increased records
  - Testing of grandfathered pipe
  - Moderate Consequence Areas (MCAs)
  - Assessments of pipelines in MCAs
    - In-line inspection, pressure test, replacement

# Mega Rule Timeline



# Possible Impacts of "Mega Rule"


- Increased costs for testing, data acquisition, or pipe assessments.
- Acceleration of our replacement program.
  - Collaborate with regulators to determine the best path.
- We will update as information becomes available.

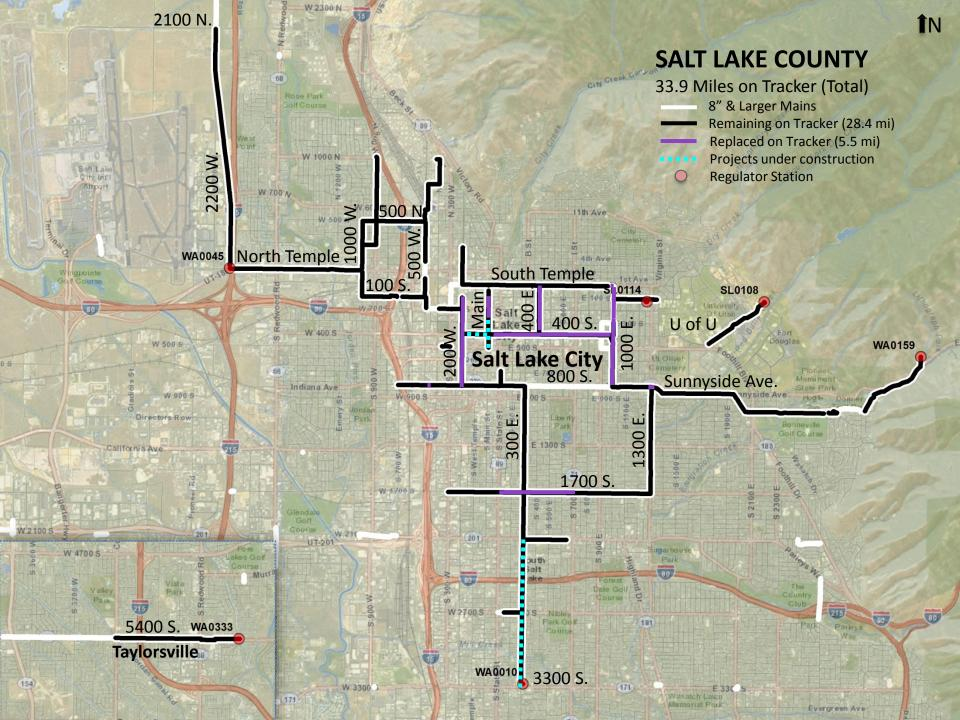
### In front of the curve

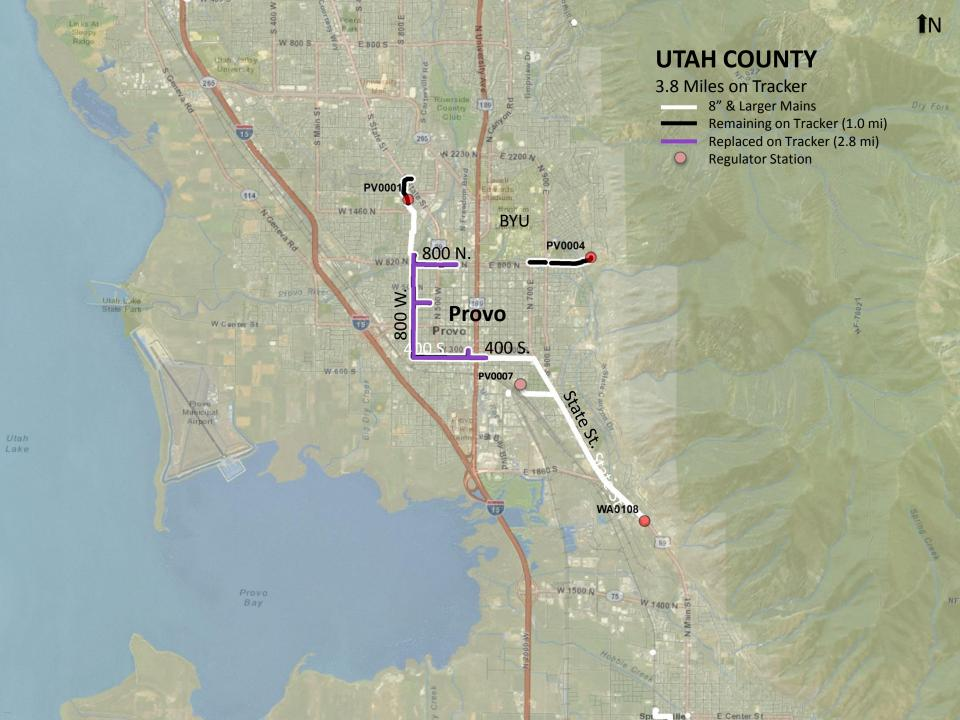


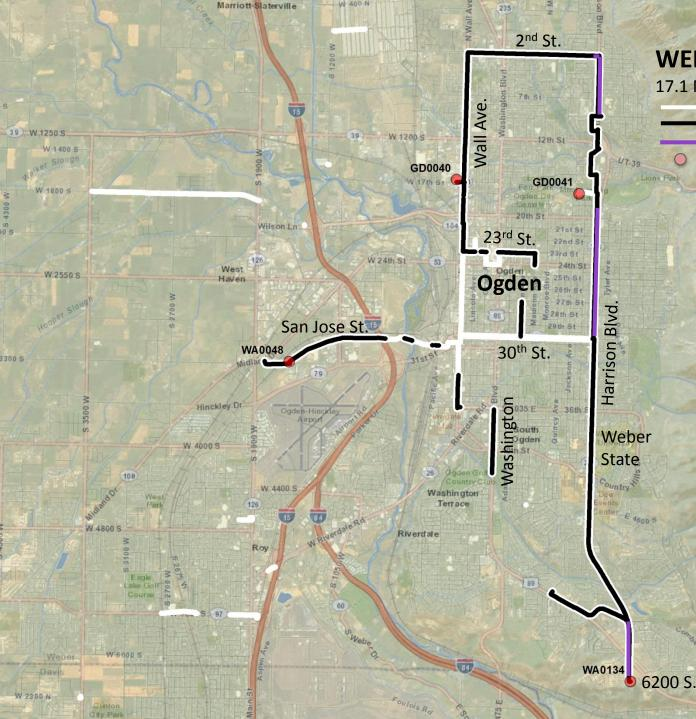
# **Belt Line Replacement**

- Belt Line Maps
- Pipe Remaining
- Belt Line 2016
  - Schedule
  - Progress Update
- Work Prioritization
- Public Relations









#### WEBER COUNTY

39

189

17.1 Miles on Tracker 8" & Larger Mains Remaining on Tracker (14.0 mi) Replaced on Tracker (3.1 mi) Regulator Station ÎN



# **Belt Line Pipe Remaining**

Salt Lak	e County	Footage						
Size	Material	1929	1930-39	1940-49	1950-59	1960-69	1970	Total
24"	Steel	0	0	0	0	11,497	0	11,497
20"	Steel	0	0	5,572	0	2,784	0	8,356
16"	Steel	53,992	0	0	0	21	33	54,046
12"	Steel	14,416	0	0	2,100	2,686	0	19,202
10"	Steel	1,884	3,431	7,991	12,046	722	24	26,098
8"	Steel	2,408	0	9	13,031	15,045	0	30,493

Salt Lake County Footage 149,692

Salt Lake County Miles 28.4

Utah C	County	Footage						
Size	Material	1929	1930-39	1940-49	1950-59	1960-69	1970	Total
12"	Steel	0	0	154	0	0	0	154
10"	Steel	0	0	0	0	3,235	0	3,235
8"	Steel	0	0	0	86	1,629	0	1,715
								_

Utah County Footage 5,104

Utah County Miles 1.0

Weber	County				Footage			
Size	Material	1929	1930-39	1940-49	1950-59	1960-69	1970	Total
16"	Steel	0	0	0	0	17	0	17
14"	Steel	0	0	0	17,753	36	0	17,789
10"	Steel	1,230	5,838	0	12,827	2,401	0	22,296
8"	Steel	2,093	0	3,983	12,431	15,339	0	33,846

Weber County Footage 73,948

Weber County Miles 14.0

Davis	County	Footage						
Size	Material	1929	1930-39	1940-49	1950-59	1960-69	1970	Total
12"	Steel	0	0	0	0	2,901	0	2,901
10"	Steel	418	0	0	64,553	0	0	64,971
8"	Steel	0	0	0	0	7,336	0	7,336


Davis County Footage 75,208

Davis County Miles 14.2

Footage	Miles
149,692	28.4
5,104	1.0
73,948	14.0
75,208	14.2
303,952	57.6
	149,692 5,104 73,948 75,208

# Belt Line 2016

- Current 2016 Projects Schedule:
  - Salt Lake County
    - 400 E in SLC (October March)<sup>1</sup>
    - Main St 400 S Ph2 in SLC (October – June)<sup>1</sup>
    - 300 E in South Salt Lake (February – December)
    - 1700 S in SLC (Fall)
  - Projects deferred until 2017 (\$2M budget reduction)
    - 100 S in SLC



<sup>1</sup>Projects started in 2015

Belt Line:	400 E between So. Temple and 400 S in Salt Lake City, Salt Lake Co.
Construction:	Completed in March
Challenges Include:	No major challenges
2016 Budget:	\$350,000
Footage:	1,400 ft. in 2016 (3,000 ft. total)



Belt Line:	Main St from So. Temple-100 S & 300 S-600 S; 400 S from 50 E to 200 W in Salt Lake City, Salt Lake Co.
Construction:	October 2015 - June 2016
Challenges Include:	Limited workspace, running line, working hour restrictions in State roads, crossing TRAX at 400 S, 2,400 foot reroute required
2016 Budget:	\$ 1,600,000
2016 Footage:	3,500 ft.





Belt Line:	Salt Lake County Belt Line Replacement – 8,900 ft. 300 E between 2100 S and 3300 S in South Salt Lake
Construction:	February – December
Challenges Include:	Limited workspace, pick and relay due to congested utility corridor
Budget:	\$6,000,000
Footage:	8,900 ft.



Belt Line:	1700 S between 700 E & 1300 E in Salt Lake City, Salt Lake Co.	
Construction:	Fall 2016	
Challenges Include:	Limited closures and workspace	
2016 Budget:	\$340,000 <sup>1</sup>	
Footage:	1,300 <sup>1</sup> ft. (4,600 ft. total project)	an a
1700 S	Salt Lake C	City Existing Belt Line Proposed Install (2016)

1. Project scope for 2016 may be adjusted for available time and budget.

# **Public Relations Efforts**

 Praised by Salt Lake City and Ogden City for coordination efforts and public involvement



Main Street in Salt Lake City



#### **Project Segment Map for Downtown SLC**



# **Work Prioritization**

- How is work prioritized?
  - A schedule based on criterion found in Settlement Stipulation, Docket 13-057-05, Exhibit 5
- Risk = Threats x Consequences
  - Threats
    - Age of pipe, corrosion, equipment failure, excavation damage, incorrect operation, material, natural forces, outside forces, weld & joint failure, other threats
  - Consequences
    - Population density, business districts, critical facilities (hospitals, schools, nursing homes, and churches), main diameters

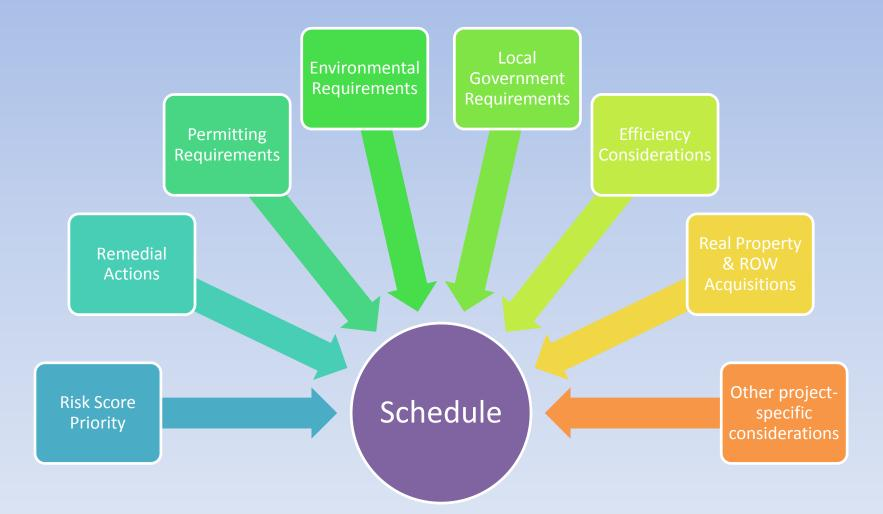
# **Project Segments**

• Prioritized by relative risk score

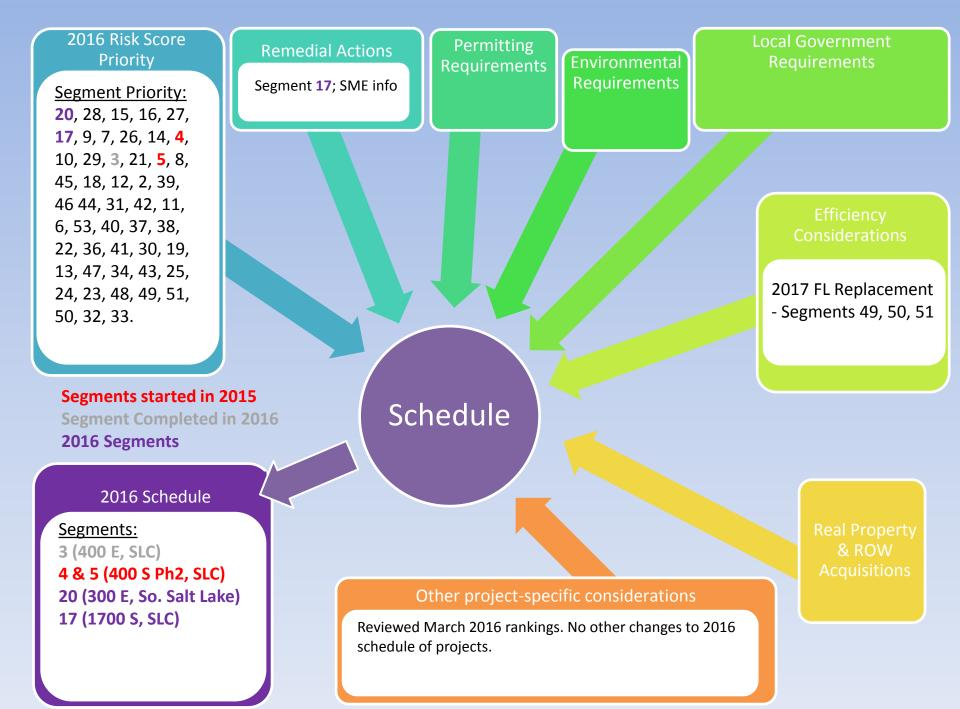
March 2016 Risk Score Priority

Segment Priority: Partially Complete Segments
20, 28, 15, 16, 27, 17, 9, 7, 26, 14, 4, 10, 29, 21, 5,
8, 45, 18, 12, 39, 46, 44, 31, 42, 11, 6, 53, 40, 37,
38, 22, 36, 41, 30, 19, 13, 47, 34, 43, 25, 24, 23, 48,
49, 51, 50, 32, 33.
Completed segments:
1, 2, 3, 35, 52, 54

# Scheduling Belt Line Replacements



Scheduling per Section III of the Settlement Stipulation, Docket 13-057-05, Exhibit 5



# Belt Line 2015 Cost Variances

Project	Budget	Actual	Variance	Explanation
Salt Lake County	\$6,960,000	\$6,581,644	\$378,356	Installed less footage
Weber County	\$2,650,000	\$5,049,690	\$(2,399,690)	Replaced additional 3,300 ft. (Additional project on Harrison due to Ogden City project conflict)
Total	\$9,610,000	\$11,631,334	\$(2,021,334)	

# **High Pressure Replacement**

- HP Replacement Program Evaluation Criteria
  - Risk weighting factors
  - Feeder Line Prioritization
  - Risk Prioritization Update
  - Scheduling Feeder Line Replacements
- 2016 Schedule
- 2016 Projects Update
- 2015 Cost Variance



#### **HP Replacement Program Evaluation Criteria**

#### **Risk = Threat x Consequence**

#### Threats

- o Construction
  - Pre 1955 High Risk
  - 1955 11/1970 Medium Risk
  - Post 11/1970\*– Low Risk
- o Reconditioned
  - Yes High
  - No Low
- o Pressure Test Records
  - Not found High Risk
- Pipe/Equipment Condition
  - SME

#### Consequences

- $\circ$  HCAs
- o Census Data

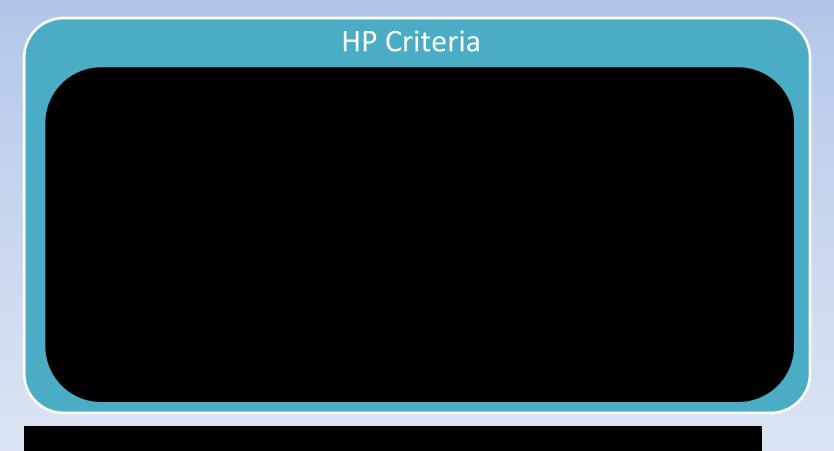
- o Manufacturing Pipe
  - Low Frequency Electric Resistance Weld (LF-ERW) – High Risk
  - Electric Flash Weld (EFW)– High Risk
  - Longitudinal Seam Weld Factor< 1.0 High Risk
  - Pre 1960 Medium Risk
  - Double Submerged Arc Weld (DSAW)
  - Submerged Arc Weld (SAW)
  - Post 1960 Low Risk

Planned Changes to how we Prioritize Pipelines for Replacement

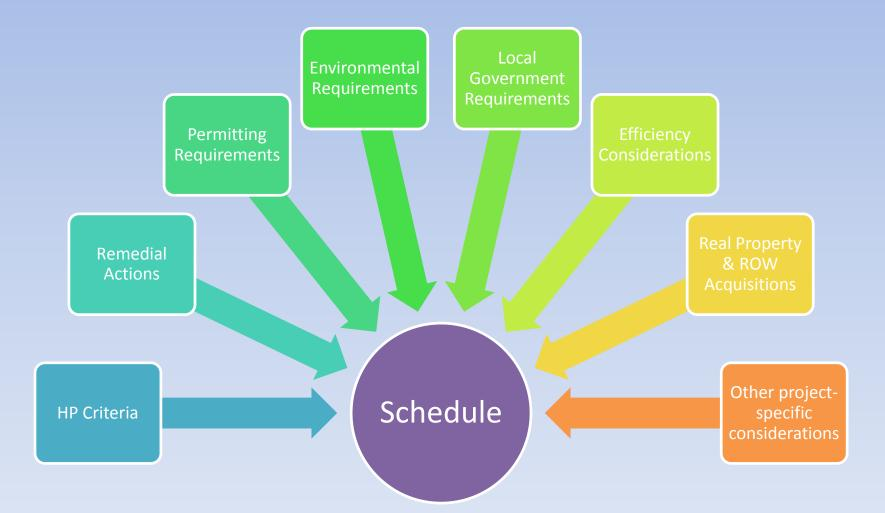
- Developing new state-of-the-art Geographical Information System (GIS) and Risk Software
- Developing algorithms utilizing industry experts and the most current industry data and research
- Plan to implement at the end of 2016

### **Feeder Lines**

• Prioritized by HP criteria

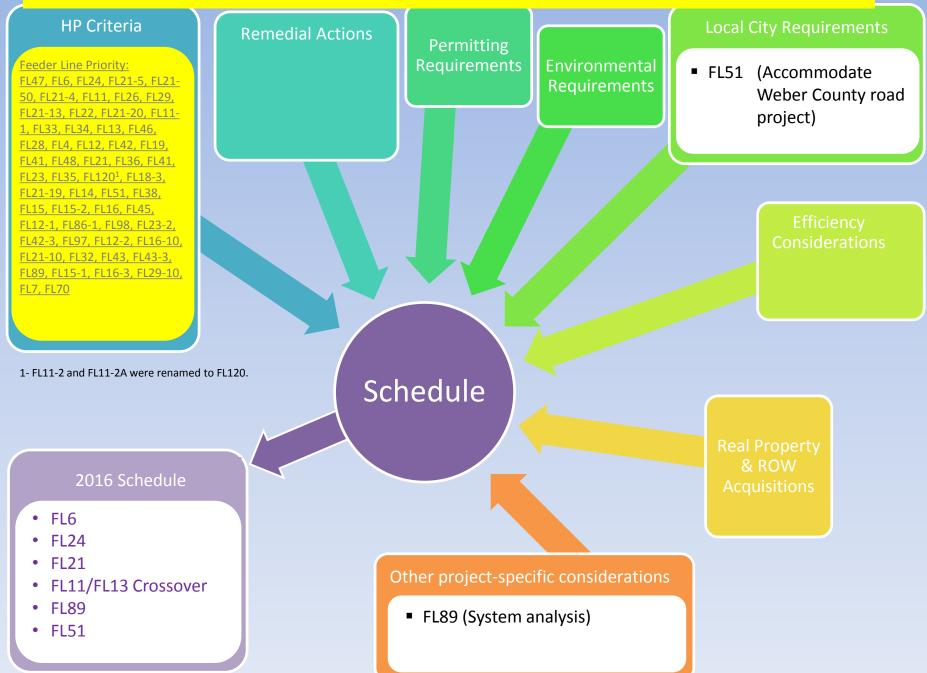


#### Scheduling Feeder Line Replacements



Scheduling per Section III of the Settlement Stipulation, Docket 13-057-05, Exhibit 4

#### **CONFIDENTIAL - - SUBJECT TO UTAH PUBLIC SERVICE COMMISSION RULE 746-100-16**



# 2016 Schedule

Line	Location
FL6	Salt Lake County
FL24	Utah County
FL21	Davis County
FL11/FL13	Salt Lake County
FL89	Uinta County
FL51	Weber County

**2016 work** 

Line:	FL6
Schedule:	Begun in 2014 and scheduled to finish Sept. 2016
Challenges Include:	permitting and easement, soil conditions, fire control, multi-use
2016 Budget	\$8,500,000
2016 Footage:	12,300 ft.



	Alpine S IR-92 - W-11000 N 146 2016 work (line will be completed)
Line:	FL24
Schedule:	Begun in 2014 and scheduled to finish Sept. 2016
Challenges Include:	negotiations for complicated utility crossings, property rights, UDOT negotiations, fire control
2016 Budget	\$27,300,000
2016 Footage:	52,000 ft.
	52,000 ft.

89

Line:FL21Schedule:May—Sept. 2016Challenges include:UDOT permitting2016 Budget\$17,000,0002016 Footage:22,000 ft.FL21(replaced by FL117)Journal Lake			
Challenges include:       UDOT permitting         2016 Budget       \$17,000,000         2016 Footage:       22,000 ft.         FL21       (replaced by FL117)         Jorth Salt Lake       1	Line:	FL21	
2016 Budget     \$17,000,000       2016 Footage:     22,000 ft.       Image: FL21       (replaced by FL117)       Jorth Salt Lake	Schedule:	May—Sept. 2016	W ods Cross
2016 Footage: 22,000 ft. FL21 (replaced by FL117) North Salt Lake	Challenges include:	UDOT permitting	S 1110
FL21 (replaced by FL117)	2016 Budget	\$17,000,000	93 - W2600-S
(replaced by FL117) North Salt Lake	2016 Footage:	22,000 ft.	
			(replaced by FL117) North Salt Lake

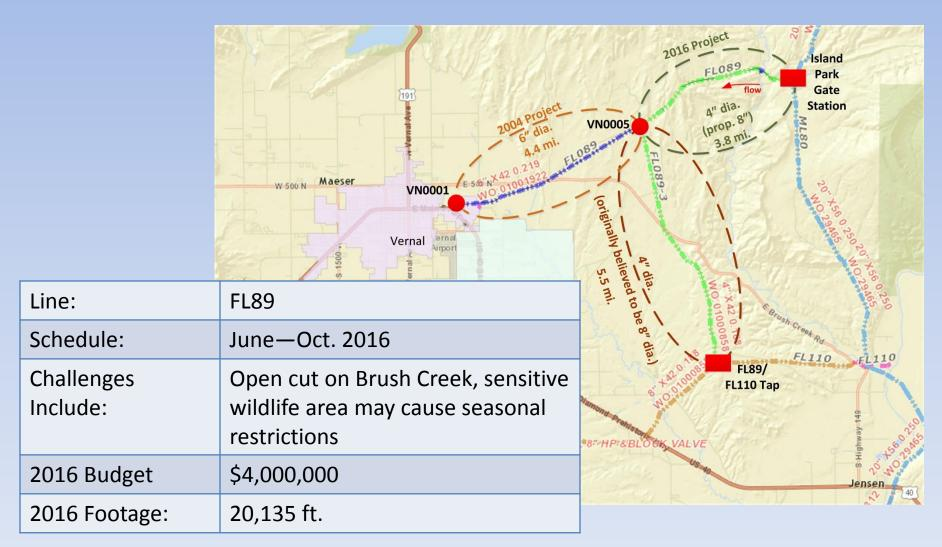
\*New installation will be named FL117

Hwy 201

#### FL11/FL13 Crossover

Line:	FL11/FL13 Crossover	
Schedule:	July—Sept. 2016	
Challenges Include:	Contaminated soils, high water table, high traffic on Hwy 201	
2016 Budget	\$1,250,000	5
2016 Footage:	300	1

Magna



Line:	FL51	
Schedule:	Complete	
Challenges Include:	Coordinating construction schedules	
2016 Budget	\$4,000,000	
2016 Footage:	6,964 ft.	



# 2015 Cost Variance

Project	Budget	Actual	Variance	Explanation
FL6	\$13,000,000	\$15,262,346	\$(2,262,346)	Unanticipated costs related to property condemnation, a route through a neighborhood that differed from design and complications with Draper City
FL24	\$32,466,656	\$31,805,125	\$661,532	Orem City requirements delayed work on State Street
FL34	\$3,000,000	\$339,779	\$2,660,221	Change in scope
FL26	\$3,300,000	\$6,433,745	\$(3,133,745)	Unanticipated increases in project length; condemnation of water utility increased costs, including delays (demobilization and mobilization costs) and an exceptionally deep bore under Hwy 92.
Pre- engineering	\$1,490,000	\$952,707	\$537,293	
Total	\$53,256,656	\$54,793,702	\$(1,537,046)	

# **QUESTIONS?**